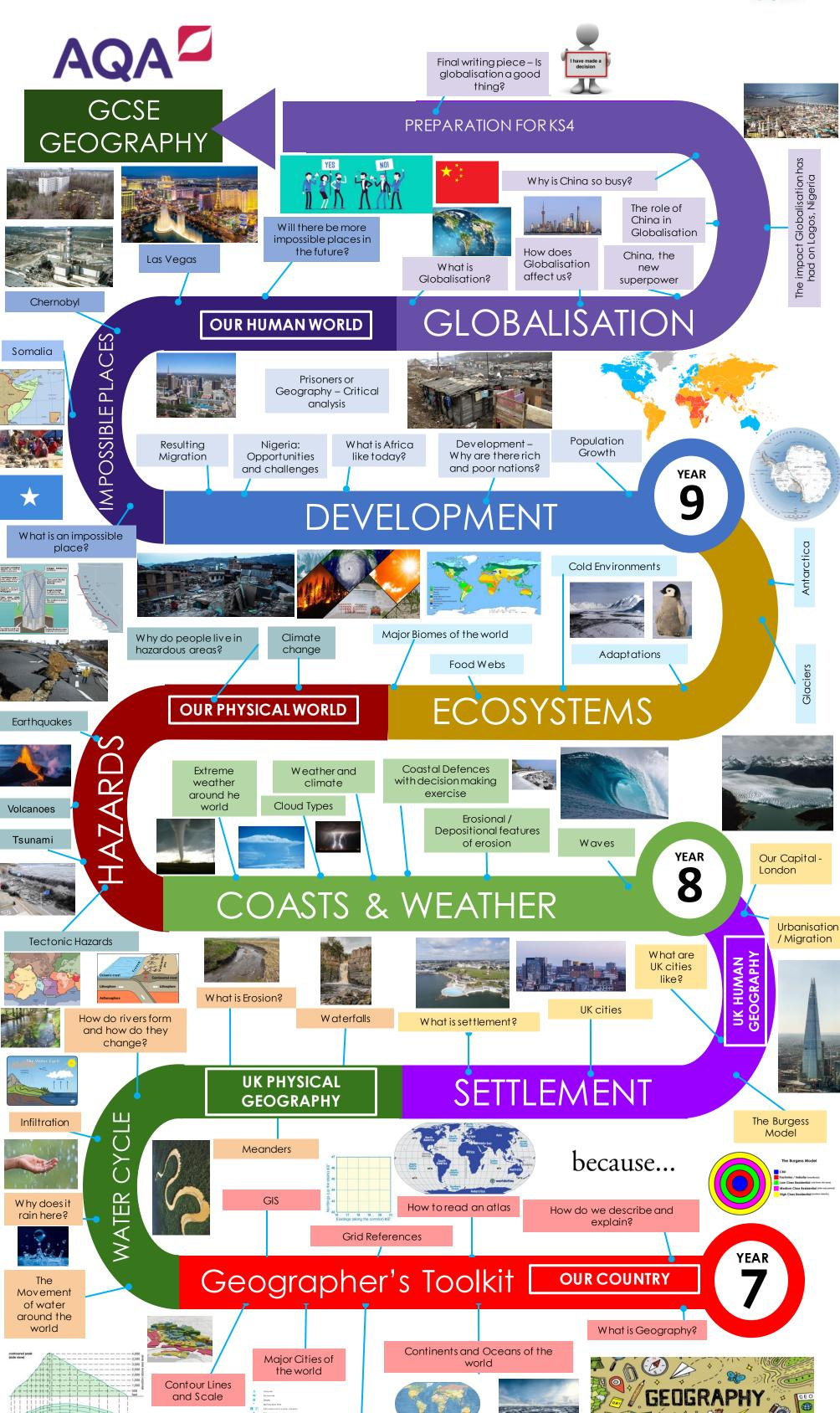
KS3 GEOGRAPHY ROADMAP





OS map symbols

KS4 & 5 GEOGRAPHY ROADMAP



UCAS application Careers advice



FUTURE PATHWAYS University College Career

FINAL EXAMS

3 day residential to Dorset



Trip to St.

Maurice



Water and Carbon Cycle

Hazards (Yr. 13)

PHYSICAL GEOGRAPHY

HUMAN GEOGRPAHY

Coastal systems and **landscapes**

Opportunities for more local

You decide

4000 word assignment

what to investigate



Contemporary Urban

RISK

Environments (Yr. 13)



fieldwork

YEAR

13

Changing Places

Global Governance and Systems

YEAR Final Geographical Skills taught

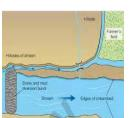
a University paper

Writtenlike

Independent project



How to make water more sustainable with examples





What influences hazard



Earthquakes with examples



Atmospheric Hazards -Hurricanes

Weather in the UK – Somerset Levels floods 2014

Water consumption around the world

Why is water important?

> Food, Water and Energy in

MANAGEMENT

HAZARDS & SKILLS



Development case study

The UK Development case study




Reducing the Development Gap

Why are there poor countries?

CHANGING ECONOMIC WORLD

DTM and Population

Pyramids



River Flooding & defences -

Bambury example

What is Development?

YEAR

Dawlish WarrenTrip

> Coastal Flooding & defences -Lyme Regis example

> > Coastal areas on OS map



Rio - Brazil

2. :

Bristol - UK





ENVIRONMENTS

Bristol Trip

Rivers on OS maps



River Profiles & Drainage

Basins

Erosional and depositional features

COASTS AND RIVERS



Erosional and depositional features

Weathering and mass

movement

Why are

cities growing in certain areas?

Urbanisation & megacities





Malaysia example



Factors of Change



Wave types

Food Chains and Food webs using an example

THE LIVING WORLD





